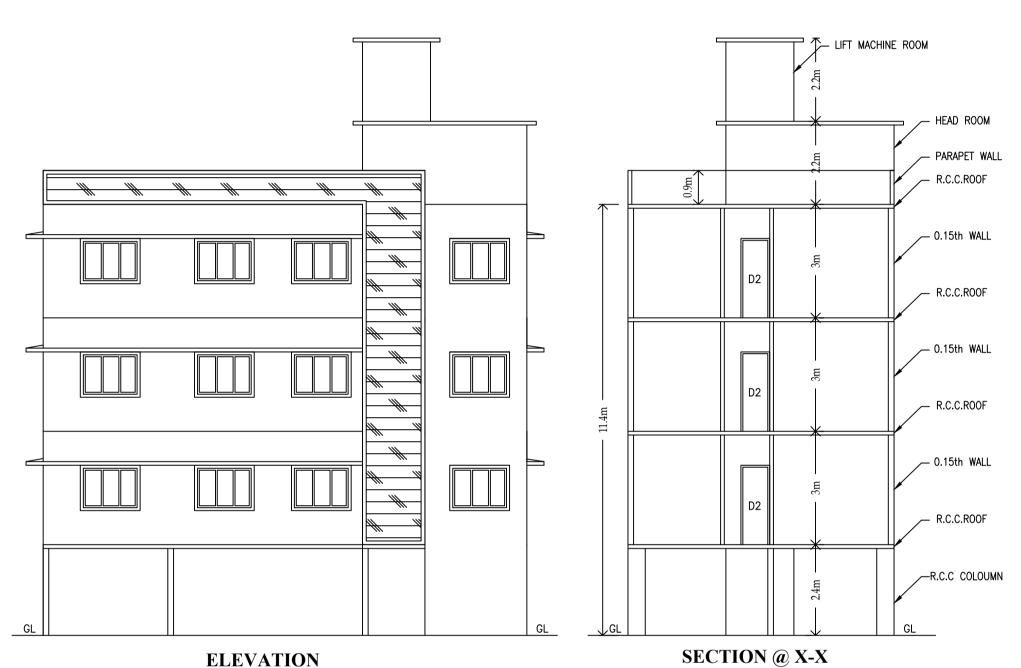
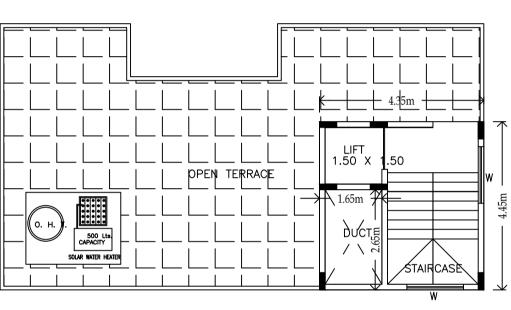


TYPICAL FIRST & SECOND FLOOR PLAN





TERRACE FLOOR PLAN

Block :A (1)

Floor Name	Total Built Up Area (Sq.mt.)		Deduct	ions (Area in So	դ.mt.)		Proposed FAR Area (Sq.mt.)	Total FAR Area	Tnmt (No.)
	(Sq.IIII.)	StairCase	Lift	Lift Machine	Duct	Parking	Resi.	(Sq.mt.)	
Terrace Floor	17.24	14.99	0.00	2.25	0.00	0.00	0.00	0.00	00
Second Floor	84.67	0.00	2.25	0.00	3.75	0.00	78.67	78.67	01
First Floor	84.67	0.00	2.25	0.00	3.75	0.00	78.67	78.67	01
Ground Floor	84.67	0.00	2.25	0.00	3.75	0.00	78.67	78.67	01
Stilt Floor	90.11	0.00	2.25	0.00	0.00	80.59	0.00	7.27	00
Total:	361.36	14.99	9.00	2.25	11.25	80.59	236.01	243.28	03
Total Number of Same Blocks	1								
Total:	361.36	14.99	9.00	2.25	11.25	80.59	236.01	243.28	03

UnitBUA Table for Block :A (1)

FLOOR	Name	UnitBUA Type	UnitBUA Area	Carpet Area	No. of Rooms	No. of Tenement
GROUND FLOOR PLAN	SPLIT 1	FLAT	58.70	58.70	7	1
TYPICAL - 1& 2 FLOOR PLAN	SPLIT 2,3	FLAT	58.70	58.70	7	2
Total:	-	-	176.11	176.11	21	3

FAR &Tenement Details

	Block	No. of Same Bldg	Total Built Up Area	Deductions (Area in Sq.mt.)					Proposed FAR Area (Sq.mt.)	Total FAR Area	Tnmt (No.)
	Same blug	(Sq.mt.)	StairCase	Lift	Lift Machine	Duct	Parking	Resi.	(Sq.mt.)		
	A (1)	1	361.36	14.99	9.00	2.25	11.25	80.59	236.01	243.28	03
	Grand Total:	1	361.36	14.99	9.00	2.25	11.25	80.59	236.01	243.28	3.00

Required Parking(Table 7a)

Block	Type	SubUse	Area	Units		Car		
Name	i ype	Subose	(Sq.mt.)	Reqd.	Prop.	Reqd./Unit	Reqd.	Prop.
A (1)	Residential	Plotted Resi development	50 - 225	1	-	1	3	-
	Total :		-	•	•	-	3	3

Parking Check (Table 7b)

Vahiala Tuna	R	eqd.	Achieved		
Vehicle Type	No.	Area (Sq.mt.)	No.	Area (Sq.mt.)	
Car	3	41.25	3	41.25	
Total Car	3	41.25	3	41.25	
TwoWheeler	-	13.75	0	0.00	
Other Parking	-	-	-	39.34	
Total		55.00		80.59	

Block USE/SUBUSE Details

Block Name	Block Use	Block SubUse	Block Structure	Block Land Use Category
A (1)	Residential	Plotted Resi development	Bldg upto 11.5 mt. Ht.	R

SCHEDULE OF JOINERY:

W

BLOCK NAME	NAME	LENGTH	HEIGHT	NOS
A (1)	D2	0.76	2.10	06
A (1)	D1	0.90	2.10	12
A (1)	ED	1.05	2.10	03
SCHEDULE	OF JOINERY	′:		
BLOCK NAME	NAME	LENGTH	HEIGHT	NOS
A (1)	V	1.00	1.20	03
A (1)	W1	1.20	1.80	03

1.50

1.80 39

Approval Condition:

This Plan Sanction is issued subject to the following conditions:

1. Sanction is accorded for the Residential Building at 21, JAWAN QTRS, B M 2nd STAGE , HOYSALA NAGAR., Bangalore.

a).Consist of 1Stilt + 1Ground + 2 only. 2. Sanction is accorded for Residential use only. The use of the building shall not be deviated to any

3.80.59 area reserved for car parking shall not be converted for any other purpose.

4.Development charges towards increasing the capacity of water supply, sanitary and power main has to be paid to BWSSB and BESCOM if any. 5. Necessary ducts for running telephone cables, cubicles at ground level for postal services & space

for dumping garbage within the premises shall be provided. 6. The applicant shall INSURE all workmen involved in the construction work against any accident

/ untoward incidents arising during the time of construction. 7. The applicant shall not stock any building materials / debris on footpath or on roads or on drains. The debris shall be removed and transported to near by dumping yard.

8. The applicant shall maintain during construction such barricading as considered necessary to prevent dust, debris & other materials endangering the safety of people / structures etc. in & around the site.

9. The applicant shall plant at least two trees in the premises. 10.Permission shall be obtained from forest department for cutting trees before the commencement of the work.

11.License and approved plans shall be posted in a conspicuous place of the licensed premises. The building license and the copies of sanctioned plans with specifications shall be mounted on a frame and displayed and they shall be made available during inspections.

12.If any owner / builder contravenes the provisions of Building Bye-laws and rules in force, the Architect / Engineer / Supervisor will be informed by the Authority in the first instance, warned in the second instance and cancel the registration if the same is repeated for the third time. 13. Technical personnel, applicant or owner as the case may be shall strictly adhere to the duties and responsibilities specified in Schedule - IV (Bye-law No. 3.6) under sub section IV-8 (e) to (k). 14. The building shall be constructed under the supervision of a registered structural engineer. 15.On completion of foundation or footings before erection of walls on the foundation and in the case of columnar structure before erecting the columns "COMMENCEMENT CERTIFICATE" shall be obtained. 16.Drinking water supplied by BWSSB should not be used for the construction activity of the building. 17. The applicant shall ensure that the Rain Water Harvesting Structures are provided & maintained in good repair for storage of water for non potable purposes or recharge of ground water at all times

having a minimum total capacity mentioned in the Bye-law 32(a). 18.If any owner / builder contravenes the provisions of Building Bye-laws and rules in force, the authority will inform the same to the concerned registered Architect / Engineers / Supervisor in the first instance, warn in the second instance and cancel the registration of the professional if the same

is repeated for the third time. 19. The Builder / Contractor / Professional responsible for supervision of work shall not shall not materially and structurally deviate the construction from the sanctioned plan, without previous approval of the authority. They shall explain to the owner s about the risk involved in contravention of the provisions of the Act, Rules, Bye-laws, Zoning Regulations, Standing Orders and Policy Orders of the BBMP.

20.In case of any false information, misrepresentation of facts, or pending court cases, the plan sanction is deemed cancelled. Special Condition as per Labour Department of Government of Karnataka vide ADDENDUM

(HosadaagiHoodike) Letter No. LD/95/LET/2013, dated: 01-04-2013 :

1.Registration of Applicant / Builder / Owner / Contractor and the construction workers working in the construction site with the "Karnataka Building and Other Construction workers Welfare Board"should be strictly adhered to

2. The Applicant / Builder / Owner / Contractor should submit the Registration of establishment and list of construction workers engaged at the time of issue of Commencement Certificate. A copy of the same shall also be submitted to the concerned local Engineer in order to inspect the establishment and ensure the registration of establishment and workers working at construction site or work place. 3.The Applicant / Builder / Owner / Contractor shall also inform the changes if any of the list of

workers engaged by him. 4.At any point of time No Applicant / Builder / Owner / Contractor shall engage a construction worker in his site or work place who is not registered with the "Karnataka Building and Other Construction workers Welfare Board".

1.Accommodation shall be provided for setting up of schools for imparting education to the children o f construction workers in the labour camps / construction sites.

2.List of children of workers shall be furnished by the builder / contractor to the Labour Department which is mandatory. 3. Employment of child labour in the construction activities strictly prohibited.

4. Obtaining NOC from the Labour Department before commencing the construction work is a must. 5.BBMP will not be responsible for any dispute that may arise in respect of property in question. 6.In case if the documents submitted in respect of property in question is found to be false or fabricated, the plan sanctioned stands cancelled automatically and legal action will be initiated.

SITE NO-3 &4

COLOR INDEX

PLOT BOUNDARY ABUTTING ROAD PROPOSED WORK (COVERAGE AREA)

EXISTING (To be retained) EXISTING (To be demolished) **VERSION NO.: 1.0.11** AREA STATEMENT (BBMP) VERSION DATE: 01/11/2018 Plot Use: Residential Plot SubUse: Plotted Resi development Land Use Zone: Residential (Main)

Application Type: Suvarna Parvangi	Land Use Zone: Residential (Main)				
Proposal Type: Building Permission	Plot/Sub Plot No.: 21				
Nature of Sanction: New	Khata No. (As per Khata Extract): 21				
Location: Ring-II	PID No. (As per Khata Extract): 82-33-21				
Building Line Specified as per Z.R: NA	Specified as per Z.R: NA Locality / Street of the property: JAWAN QTRS, HOYSALA NAGAR.				
Zone: East					
Ward: Ward-080					
Planning District: 206-Indiranagar					
AREA DETAILS:		SQ.MT.			
AREA OF PLOT (Minimum)	(A)	139.29			
NET AREA OF PLOT	(A-Deductions)	139.29			
COVERAGE CHECK		•			
ture of Sanction: New Atture of Sanction: New	%)	104.47			
Proposed Coverage Area (64.69 %	5)	90.11			
Achieved Net coverage area (64.6	9 %)	90.11			
Balance coverage area left (10.31	%)	14.36			
FAR CHECK		•			
Permissible F.A.R. as per zoning re	egulation 2015 (1.75)	243.76			
Additional F.A.R within Ring I and I	II (for amalgamated plot -)	0.00			
Allowable TDR Area (60% of Perm	.FAR)	0.00			

Approval Date: 02/05/2020 1:37:41 PM

Premium FAR for Plot within Impact Zone (-)

Total Perm. FAR area (1.75)

Achieved Net FAR Area (1.75

Residential FAR (97.01%)

Balance FAR Area (0.00)

Proposed BuiltUp Area

Achieved BuiltUp Area

Proposed FAR Area

Payment Details

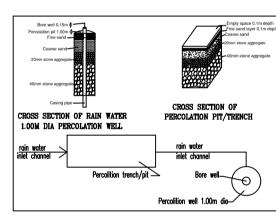
BUILT UP AREA CHECK

PROJECT DETAIL:

Authority: BBMP

Inward_No:

Sr No.	Challan	Receipt	Amount (INR)	Payment Mode	Transaction	Payment Date	Remark
SI 110.	Number	Number	Amount (IIVIX)		Number	l ayment bate	
1	BBMP/37874/CH/19-20	BBMP/37874/CH/19-20	1854	Online	109754433446	01/24/2020	
1	BBIVIP/3/0/4/CH/19-20	DDIVIP/3/0/4/CH/19-20	1004	Online	109734433440	9:23:36 AM	-
	No.	Head			Amount (INR)	Remark	
	4	9/	crutiny Egg		1051		



DETAILS OF RAIN WATER **HARVESTING STRUCTURES**

OWNER / GPA HOLDER'S SIGNATURE

HOYSALA NAGAR

The plans are approved in accordance with the acceptance for approval by the Assistant Director of town planning (EAST) on date:05/02/2020


to terms and conditions laid down along with this building plan approval.

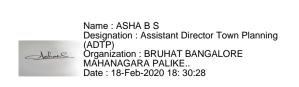
Validity of this approval is two years from the date of issue.

vide lp number: BBMP/Ad.Com./FST/1513/19-20

SOUTH BY (9.20m WIDE) ROAD

SITE PLAN (Scale = 1:200)





EXISTING OLD BUILDING TO BE DEMOLISHED

ASSISTANT DIRECTOR OF TOWN PLANNING (EAST

BHRUHAT BENGALURU MAHANAGARA PALIKE

OWNER'S ADDRESS WITH ID NUMBER & CONTACT NUMBER:

Sri. SUDHAKAR. A.N , Mrs. PRIYA REMANI & Mr, ARUNMOZHI VAITHIYANATHAN. #27, 5th 'A' CROSS, 5th MAIN, 3rd BLOCK, THYAGARAJA NAGAR. #21. JAWAN QTRS, BM 2nd STAGE,

ARCHITECT/ENGINEER /SUPERVISOR 'S SIGNATURE Arun Kumar Nagabasavanna No.869/A 17th G Main 5th Block Rajajinagar Bangalore-10/nNo.869/A 17th G Main 5tl Block Rajajinagar Bangalore-10 BCC/BL-3.6/E-2958/2006-07



PROJECT TITLE: PLAN SHOWING THE PROPOSED RESIDENTIAL BUILDING AT SITE NO-21, JAWAN QTRS, B M 2nd STAGE, HOYSALA NAGAR, BANGALORE, WARD NO-80(82) . P.I.D NO-82-33-21.

913349251-23-01-2020 DRAWING TITLE:

06-04-32\$_\$SUDHAKAR

SHEET NO: 1



243.76

236.00

243.27

243.27

361.36

361.36

0.49